

# The Climate Emergency: What Land Has to Do With It


Land use and a post-carbon world





"improve quality of life through the effective use, taxation, and stewardship of land."

@landpolicy





## MAYOR'S DESK

Anthony Flint





Introduction by Michael Bloomberg


20 CONVERSATIONS WITH LOCAL LEADERS SOLVING GLOBAL PROBLEMS



## **Legacy Cities Initiative-Community of Practice**









## **Land in Conflict: Zoning Reform**







## **Land in Conflict: The Clean Energy Transition**







#### **Land in Conservation**



Since 2016, an average of 28 million hectares have been cut down every year -- one football field of forest lost every second around the clock. theworldcounts.com



### Land, Agriculture, and Water



WRI: To feed a growing population, agricultural land is likely to expand by 600 million hectares — nearly twice the size of India — by 2050. Clearing of forests – projected to be roughly the size of the continental United States.



#### **Land and Climate Finance**

#### PLANNING MAGAZINE

Developers Help Foot Climate Resilience Bills in Boston

How the city uses land value capture to fund infrastructure projects that counter the impacts of climate change.





#### **Land and Climate Finance**



Publications / Working Papers

#### Willingness to Pay for Climate Adaptation


International Case Studies on Private Developers' Preparedness to Contribute to Urban Climate Adaptation

Erwin van der Krabben, Alexander Lord, James H. Spencer, and Stephen Buckman

August 2023 | English



## **Land Vanishing**



Projection: 1.2 billion people could be displaced globally by 2050 due to climate change and natural disasters (Institute for Economics & Peace)

www.climigration.org

## www.lincolninst.edu

@landpolicy anthony.flint@lincolninst.edu



113 BRATTLE STREET CAMBRIDGE MA 02138

LINCOLNINST.EDU

@LANDPOLICY

