
Destination Erie: A Regional Plan for the 21st Century




Photos Courtesy of Cal Robinson (Edinboro Lake, left), Visit Erie (Tom Ridge Environmental Center, middle and Perry Monument, right)





Destination Erie: A Regional Vision



Edinboro Lake, Photo Courtesy of Cal Robinson

What We Will Cover

- 1. Background (David Rouse)
 - Sustainable Communities Update
 - Destination Erie Application
 - Erie's Planning Legacy
- 2. Scope and Issues (Jake Welsh)
 - Erie County Region
 - Planning Process
 - Planning Issues
- 3. A "Non-Planner's" Perspective (Michael Fuhrman)
- 4. Questions and Discussion



Destination Erie: A Regional Vision

Background



The Sustainable Communities Planning Grant Program is part of the federal Partnership for Sustainable Communities, which brings HUD, DOT and the EPA together to ensure that the agencies' policies, programs, and funding consider affordable housing, transportation, and environmental



protection together.







Livability Principles

- 1. Provide more transportation choices.
- 2. Promote equitable, affordable housing.
- 3. Enhance economic competitiveness.
- 4. Support existing communities.
- 5. Coordinate and leverage federal policies & investment.
- **6.** Value communities and neighborhoods.



Regional Planning Grants

2011 Appropriations

- \$96 Million for Sustainable Communities Regional Planning Grants
- \$500 Million in Funding Requests from 110 applicants in All 50 States

Applications from Pennsylvania

- 1. Lehigh Valley Economic Development Corporation, Bethlehem*
- 2. Southwestern Pennsylvania Commission, Pittsburgh
- 3. Tri-County Regional Planning Commission, Harrisburg
- 4. City of Harrisburg
- 5. North Central PA Regional Planning & Development, Ridgway
- 6. Delaware Valley Regional Planning Commission
- 7. York County
- 8. Erie County

^{*} Preferred Sustainability Status from 2011



Regional Planning Grants

29 Awards out of 110 Applicants announced November 20, 2011

2 Awards for Regional Planning in Pennsylvania

- Erie County: \$1,800,000

 Funding to develop *Destination Erie: A Regional Plan for Sustainable Development*with the goals of creating a shared vision for a sustainable future and a

 measurable implementation program.
- Lehigh Valley Economic Development Corporation: \$3,400,000 Funding to develop the *Lehigh Valley Sustainability Plan* to promote the adoption of affordable housing policies at the municipal level and foster transit related land development to support public transportation.

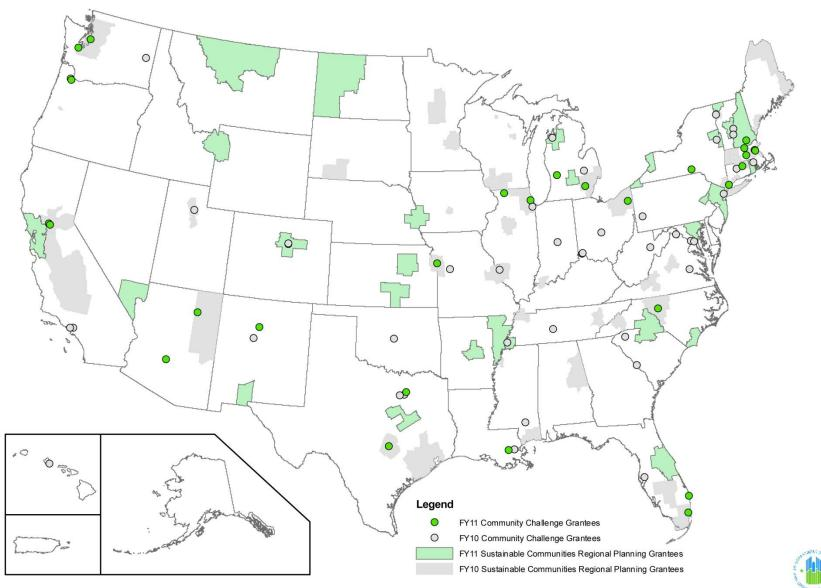


Pennsylvania Applications

- City of Pittsburgh
- Pennsylvania Department of Community & Economic **Development**
- City of Philadelphia Planning Commission
- Borough of Clarion
- City of Lancaster

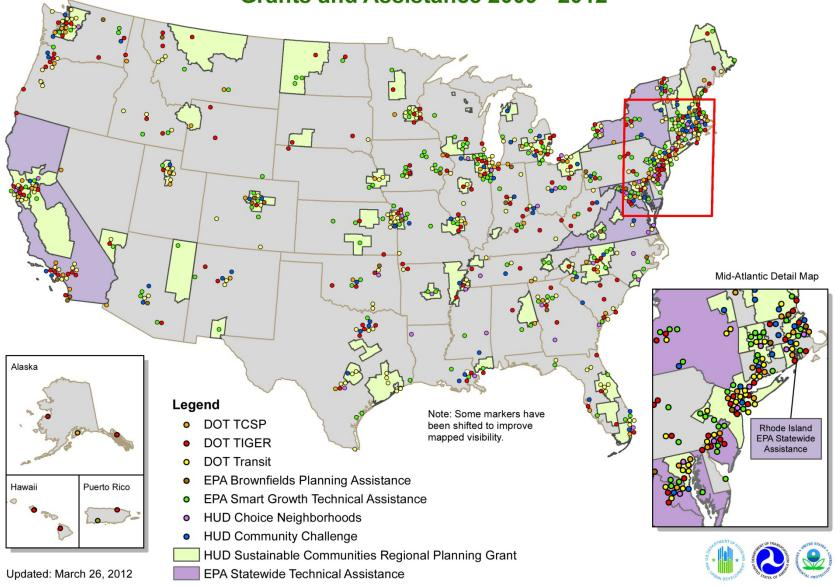
No Community Challenge Grants Awarded in Pennsylvania FY 2011

HUD Sustainable Communities Grantees, FY2010 - FY2011





HUD-DOT-EPA Partnership for Sustainable Communities Grants and Assistance 2009 - 2012







What's Next for Sustainable Communities Planning?

- No FY 2012 Funding
- Uncertain FY 2013 Funding

President Obama's FY 2013 Budget Included \$100 Million

- \$50 Million for Regional Planning Grants
- \$50 Million for Community Challenge Grants

2013 Congressional Budget Included \$0 (Passed June 29, 2012)

"None of the funds made available may be used for any new grant under the livable communities program of the Department of Transportation or the sustainable communities program of the Department of Housing and Urban Development or to implement any transfer of funds for any such new grant."


2013 Senate Budget Included \$50 Million for Planning & Challenge Grants



Destination Erie: Ingredients of a Successful Application

- Broad-based Regional Consortium (72 Members)
- Geographic scope: Erie County (mid-sized region)
- Well-conceived work program / identified capacity to carry it out
- Addressed HUD's rating factors
- Unique aspects that set it apart
 - Economic strategy: five counties in three states
 - Erie's planning legacy

Erie's Planning Legacy







Railway in Corry (Library of Congress)

General Electric, 1941 (Library of Congress)

Hammermill Paper Co. (eriepostcards.com)







Waldameer Beach Postcard (unknown)

Boston Store (Under the Clock)

State Street North (Epodunk.com)



Erie's Planning Legacy: 1913 Nolen Plan



Erie's Planning Legacy: 1963 Rotival Plan





I-79 to Pittsburg

Bayfront Parkway, next to Downtown

Bayfront View

Maurice Rotival Photos: Skyscraperpage.com, Chamber of Commerce Yale Digital Database





Perry 200 Celebration

 Celebrating Commodore Perry / Battle of Lake Erie during War of 1812

Sparked Erie's growth and development

30 Events over 18 months

 Coordination to generate enthusiasm, gain public input, educate public



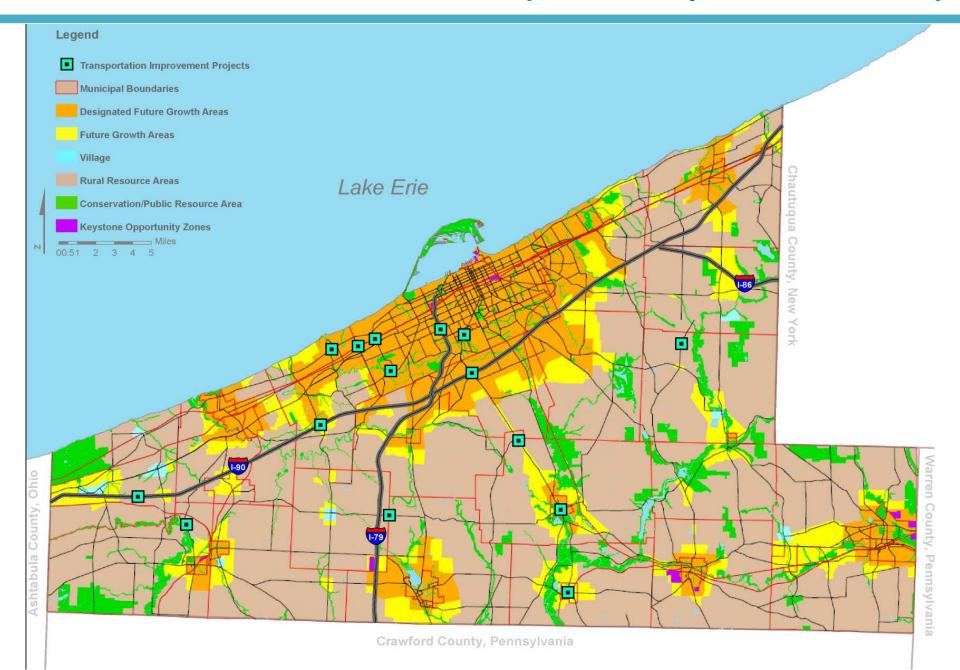
Destination Erie: A Regional Vision

Scope and Issues

Destination Erie: A Regional Vision



Growth and Preservation Areas (2003 Comprehensive Plan)



Sustainable Communities Regional Planning Grant Program

Supports multijurisdictional efforts to integrate planning and investments

Address Challenges:

- 1. Economic competitiveness and revitalization
- 2. Social equity, inclusion, and access to opportunity
- 3. Energy use and climate change
- 4. Public health and environmental impact

Outcomes:

- 1. Regional plans aligned with local plans & investments
- 2. Aligned region with federal planning & investment
- 3. Increased participation by marginalized groups
- 4. Reduced disparities among regional population
- 5. Decrease vehicle-miles-traveled and emissions
- 6. Decrease housing & transportation costs
- 7. Increase infill redevelopment and minimize displacement
- 8. Increase low income access to transit





Regional Planning Process

Phase 1: Initiation and Regional Assessment

Where are we now?

Public Participation Plan

Public Launch /
Stakeholder Interviews

Project Website

Existing Conditions & Trends Report

Phase 2: Vision, Scenarios,& Strategy Development

What do we want to be?

Public Workshop #1

Trend and Alternative Scenarios

Public Workshop #2

Regional Vision Statement

Preferred Future Direction

Phase 3: Vision & Action Plan

How do we get there?

Public Workshop #3

Plan Framework & Strategies

Draft Plan Development

Public Workshop #4

Final Plan

Mar 2012 - Dec 2012

Sep 2012 – Oct 2013

Nov 2013 – Feb 2015

CAPACITY BUILDING

PUBLIC ENGAGEMENT



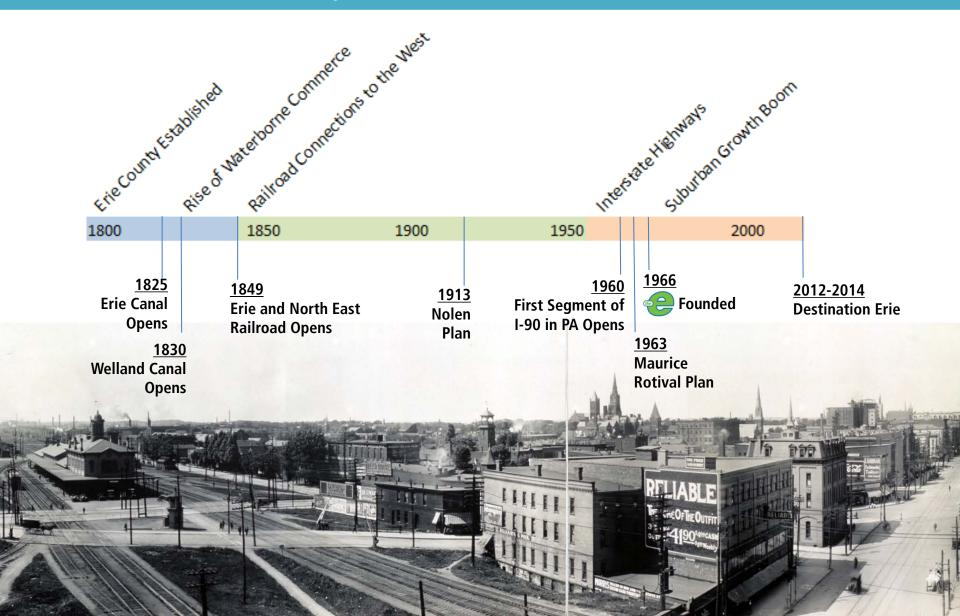
1 Task Force / 5 Work Groups

- Community Engagement Task Force (Improve public participation, involve hard to reach communities across region)
- Work Groups
 - Transportation and Infrastructure (transportation, mobility, water and sewer, telecommunications, energy, freight, shipping)
 - **Environment** (water, environmentally valuable land, parks, recreation and open space, agricultural resources, climate and air quality, historic and cultural resources)
 - Housing and Neighborhoods (community form, housing, affordability)
 - **Economy and Workforce** (employment, economic growth, tourism, linkages to education, housing, transportation)
 - Community Facilities (regional institutions and services, major cultural and nonprofit organizations, public safety)



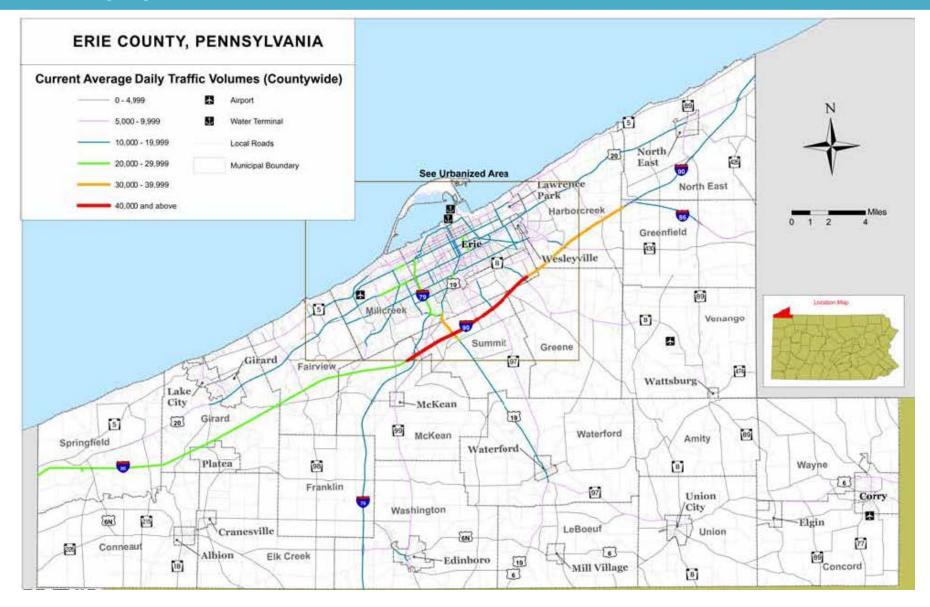
Transportation and Infrastructure

Milestones in Erie Transportation



Transportation and Infrastructure

Roadway System



Environment

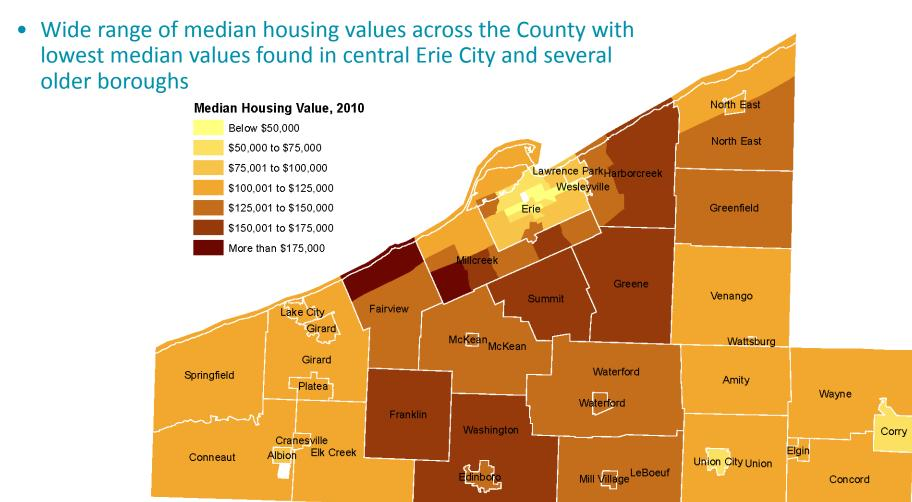
Agricultural Resources



Housing and Neighborhoods

Value of Owner Housing Stock

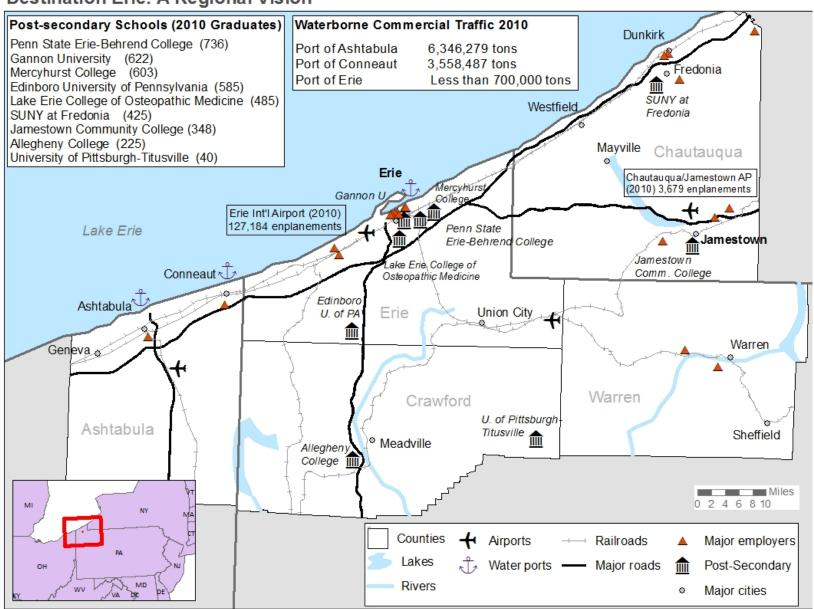
- Newer housing in townships is higher-valued housing
- Median housing value in Erie City is \$82,400 compared to \$111,300 for Erie County (\$159,300 in PA)



Economy and Workforce

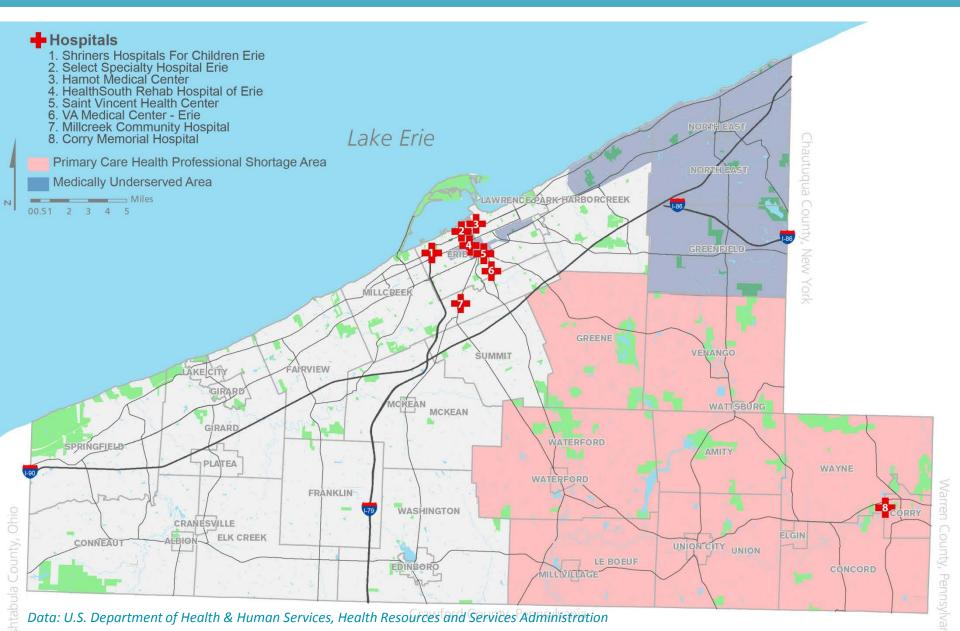
Examples of Larger Regional Economic Assets

Destination Erie: A Regional Vision



Community Facilities

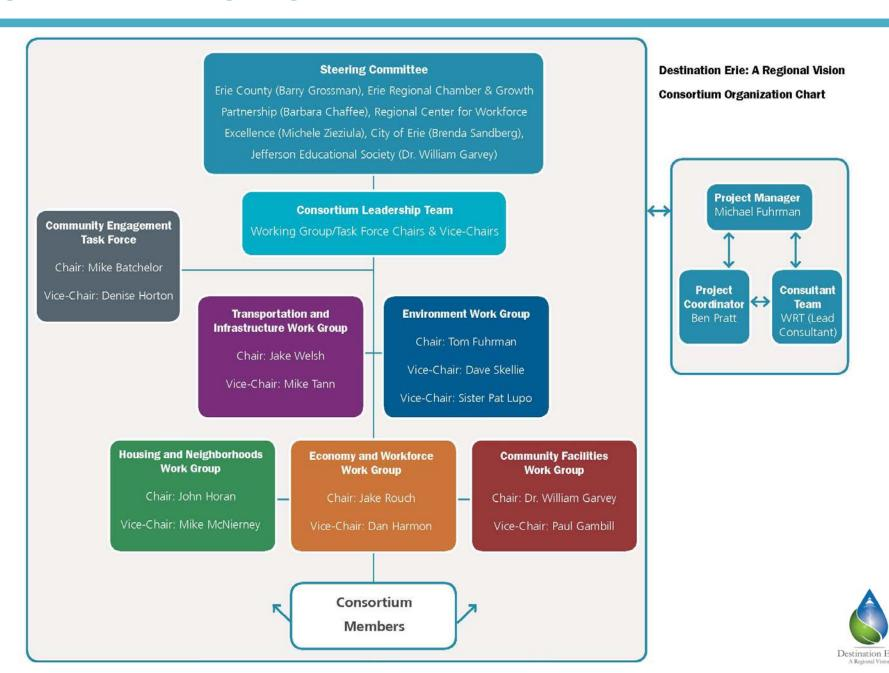
Health Resources



Destination Erie: A Regional Vision

A "Non-Planner's" Perspective

Regional Planning Organization



Community Engagement

- Public Workshops
- Meetings in a Box
- Open Houses, Events
- Website, Social Media
- Community Engagement Task Force
- Focus Groups





Destination Erie: A Regional Plan for the 21st Century



Photos Courtesy of Cal Robinson (Edinboro Lake, left), Visit Erie (Tom Ridge Environmental Center, middle and Perry Monument, right)

Questions and Discussion

PA Chapter of the American Planning Conference 2012 Annual Conference October 15, 2012

